

Ordinance No 246

Ord. No 246

An ordinance adopting certain reports of surveys of the City Surveyor which said reports and surveys show the boundaries and descriptions and plats of the parts of blocks Nos 57, 58, 59, 62, 63, and 64 in the City of Albany Lane County Oregon and the parcels of land therein contained necessary for rights of way for the construction and maintaining of a sewer over and across each of said blocks said reports of such surveys having been filed with the Recorder of said on the 7th day of May 1892

Whereas the Common Council of the City of Albany did on the 16 day of April 1892 declare by Resolution No 23 that it is necessary and expedient to lay and construct a sewer over and across block No 57 in the City of Albany Oregon at or near the center of said block and in a direction running parallel with the north boundary line of said block and the parcels of land therein over and across which said sewer is proposed to be constructed being private property and also that it is expedient to lay and construct a sewer over and across block 58 in said City of Albany at or near the center of said block and running in a direction parallel with the north boundary line thereof, said block and parcels of land therein over and across which it is proposed to construct said sewer being private property  
 And Whereas said Council did on the 16 day of April 1892 declare by Resolution No 23 that it is expedient to lay and construct a sewer over and across block 59 in said City at or near the center of said block and running in a direction parallel with the north boundary line <sup>of said block</sup> said block and parcels of land <sup>therein</sup> over which it is proposed to construct such sewer

being private property, and also that it is expedient to lay and construct a sewer over and across block No 62 in said city, at or near the center thereof and running in a direction parallel with the north boundary line of said block, said block and the parcels of land therein over which it is proposed to construct such sewer being private property and also that it is necessary and expedient to lay and construct a sewer over and across block No 63 in said City of Albany, at or near the center of said block and running in a direction parallel with the north boundary line thereof, said block and the parcels of land therein over and across which it is proposed to lay and construct such sewer being private property and also that it is expedient to lay and construct a sewer over and across block No 64 in said City, at or near the center of said block and running in a direction parallel with the north boundary line thereof, said block and parcels of land therein over which it is proposed to construct such sewer being private property, And

Whereas said Council did on said 16 day of April 1892 direct and order the Supervisor of said City to survey and make a full and perfect description and plat of the boundaries of such respective proposed sewers and the portions of said blocks respectively and the parcels of land therein necessary to be appropriated as and for a right of way for such sewers respectively and to mark the boundaries of such sewers and parcels of land required for rights of way for the laying and constructing of each of such sewers and to report such surveys respectively in writing

to said Council and  
 Whereas said Surveyor did make such  
 surveys as so directed by said Resolution and  
 on the 5<sup>th</sup> day of May 1892 did make his  
 reports in writing to said Council of his  
 surveys and descriptions of a right of way  
 for a sewer over and across each of said  
 blocks in the City of Albany and of the  
 portion of the parcels of land in said  
 blocks necessary for a right of way for  
 the construction of a sewer over and  
 across each of said blocks, and did append  
 to each of said reports a correct plat of  
 each of said surveys showing the particular  
 portions of each of said blocks and the  
 respective parcels of land therein, required for  
 the respective rights of way necessary for  
 the constructing and maintaining of each  
 of such sewers over and across such  
 portions of said blocks and parcels of  
 land therein, therefore.


The People of the City of Albany do Ordain as follows

Section 1 That the said report of said City  
 Surveyor of his said survey of a right  
 of way for a sewer over and across block  
 No 57 in the City of Albany, Linn County  
 Oregon which said original report is as  
 follows, be and the same is hereby in  
 all things approved and adopted.

Albany Oregon May 2<sup>nd</sup> 1892

To the Honorable Mayor and Council of the  
 City of Albany  
 In accordance with Res-  
 olution No 23 said resolution having been  
 adopted by the Council at a meeting

shered held on the 16th day of April 1892.  
 I most respectfully report to you that I  
 have made the following survey in Block  
 No 57 in the City of Albany Linn County  
 Oregon as directed to be made by said  
 resolution No 20 and hereby report that  
 it is necessary to appropriate the following  
 described parcels of land situated in said  
 block for a right of way for the construction  
 of a sewer over and across said block, to-wit:  
 Beginning at a point on the eastern boundary  
 of Block 57 in the City of Albany Linn County  
 Oregon 101 feet from the north east corner  
 of said block and running thence westerly  
 and parallel with the northern boundary of  
 said block to the western boundary of said  
 block thence southerly and along said western  
 boundary 20 feet, thence easterly and parallel  
 with the southern boundary of said block  
 to the eastern boundary of said block thence  
 northerly, and along said eastern boundary  
 to the place of beginning and the foregoing  
 description is a description of the required  
 right of way for the construction of a  
 sewer over and across said block.



That the above descriptions of plat and boundaries  
 for such sewer are as surveyed and marked  
 by me in pursuance of said resolution

H. B. Carr

Section 2 That the said report of said City Surveyor of his said survey of a right of way for a sewer over and across block 58 in the City of Albany Linn County Oregon which said original report is as follows, be and the same is hereby in all things approved and adopted

Albany Oregon May 2<sup>nd</sup> 1892

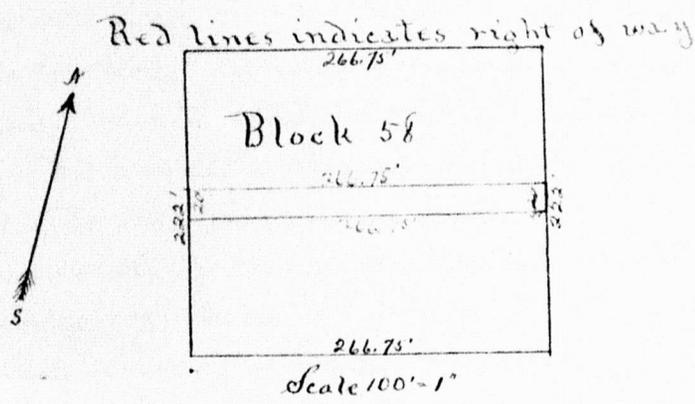
To the Honorable Mayor and Council of the City of Albany

In accordance with Resolution No 23 said resolution having been adopted by the Council at a meeting thereof held on the 16<sup>th</sup> day of April 1892. I most respectfully report to you that I have made the following survey in block No 58 in the City of Albany as directed to be made by said resolution No 23 and hereby report that it is necessary to appropriate the following described parcels of land situated in said block for a right of way for the construction of a sewer over and across said block, to-wit, Beginning at a point on the western boundary of block 58 in the City of Albany Linn County Oregon 101 feet from the north east corner of said block and running thence easterly and parallel to the northern boundary of said block 133 <sup>3</sup>/<sub>4</sub> feet thence southerly and parallel with the western boundary of said block 20 feet thence westerly and parallel with the southern boundary of said block to the western boundary of said block thence northerly and along said western boundary to the place of beginning, also.

Beginning at a point on the eastern boundary of block 58 in the City of Albany Linn County Oregon 101 feet from the north east corner of said block and running

thence westerly and parallel with the northern boundary of said block 133.75 feet thence southerly and parallel with the eastern boundary of said block 20 feet thence easterly and parallel with the southern boundary of said block to the eastern boundary of said block thence northerly and along said eastern boundary to the point of beginning and that the following is a description of the required right of way for the construction of a sewer over and across said block

Beginning at a point on the eastern boundary of block 58 in the City of Albany Linn County Oregon 101 feet from the north east corner of said block and running thence westerly and parallel with the northern boundary of said block to the western boundary of said block thence southerly and along said western boundary 20 feet thence easterly and parallel with the southern boundary of said block to the eastern boundary of said block thence northerly and along said eastern boundary to the point of beginning



That the above descriptions and boundaries for such sewer are as surveyed and marked by me in pursuance of said resolution

W. B. Barr  
City Surveyor

Section 3 That the said report of said City Surveyor of his said survey of a right of way for a sewer over and across block No 59 in the city of Albany Linn County Oregon which said original report is as follows be and the same is hereby in all things approved and adapted.

Albany Oregon May 2<sup>nd</sup> 1892

To the Honorable Mayor and Council of the City of Albany.

In accordance with Resolution No 23 said resolution having been adopted by the Council at a meeting thereof held on the 16<sup>th</sup> day of 1892. I most respectfully report to you that I have made the following survey in block No 39 in the City of Albany Linn County Oregon as directed to be made by said resolution No 23 and hereby report that it is necessary to appropriate the following described parcels of land situated in said block for a right of way for the construction of a sewer over and across said block; to-wit:

Beginning at a point on the western boundary of block 59 in the City of Albany Linn County Oregon 101 feet from the north west corner of said block and running thence easterly and parallel with the northern boundary of said block 133 $\frac{1}{2}$  feet thence southerly and parallel with the eastern boundary of said block 10 feet thence westerly and parallel with the southern boundary of said block to the western boundary of said block thence northerly and along said western boundary to the point of beginning. also:

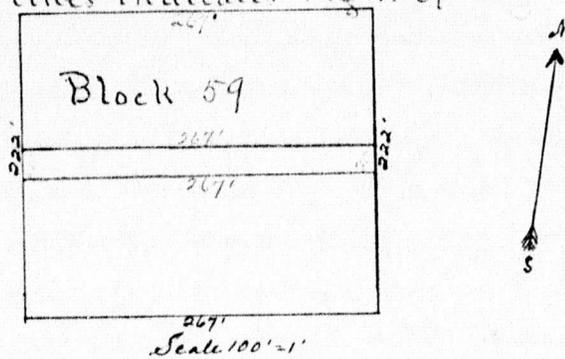
Beginning at a point on the eastern boundary of block 59 in the City of Albany Linn County Oregon 101 feet from the north east corner of said block and running thence westerly and parallel with the northern boundary of said

Block 133 1/2 feet thence southerly and parallel with  
the eastern boundary of said block 10 feet thence  
easterly and parallel with the southern boundary  
of said block to the eastern boundary of  
said block, thence northerly and along said  
eastern boundary to the point of beginning, also;  
Beginning at a point on the eastern boundary  
of block 59 in the city of Albany Linn County  
Oregon 111 feet from the north east corner of  
said block and running thence westerly and  
parallel with the southern boundary of said  
block 133 1/2 feet thence southerly and parallel  
with the eastern boundary of said block  
10 feet thence easterly and parallel with the  
southern boundary of said block to the  
eastern boundary of said block thence  
northerly and along said eastern boundary  
to the point of beginning also.

Beginning at a point on the western bound-  
ary of block 59 in the City of Albany Linn  
County Oregon and 111 feet from the north  
west corner of said block and running  
thence easterly and parallel with the southern  
boundary of said block 133 1/2 feet thence  
southerly and parallel with the western  
boundary of said block 10 feet thence westerly  
and parallel with the southern boundary  
of said block to the western boundary  
of said block thence northerly and along  
said western boundary to the point of  
beginning, and that the following is a  
description of the required right of way for  
the construction of a sewer over and across  
said block. Beginning at a point on the  
eastern boundary of block 59 in the City of  
Albany Linn County Oregon 101 feet from the  
North east corner of said block and  
running thence westerly and parallel with  
the northern boundary of said block to the

western boundary of said block, thence southerly and along said western boundary 20 feet thence easterly and parallel with the southern boundary of said block to the eastern boundary of said block, thence northerly and along said eastern boundary to the point of beginning.

Red lines indicates right of way



That the above descriptions plat and boundaries for such sewer are as surveyed and marked by me in pursuance of said resolution  
 W. B. Barr  
 City Surveyor

Section 4. That said report of said City Surveyor of his said survey of a right of way for a sewer over and across block No 62 in the City of Albany Lin County Oregon which said original report is as follows, be and the same is hereby in all things approved and adopted

Albany Oregon May 7th 1892.

To the Honorable Mayor and Council of the City of Albany

In accordance with Resolution No 23 said resolution having been adopted by the Council at a meeting thereof held on the 16th day of April 1892. I most respectfully report to you that I have made the following survey in block No 62 in the

City of Albany, Linn County, Oregon as directed  
to be made by said resolution No 23 and  
hereby report that it is necessary to open  
and create the following described parcels of land  
situated in said block for a right of way  
for the construction of a sewer over and  
across said block, to-wit:

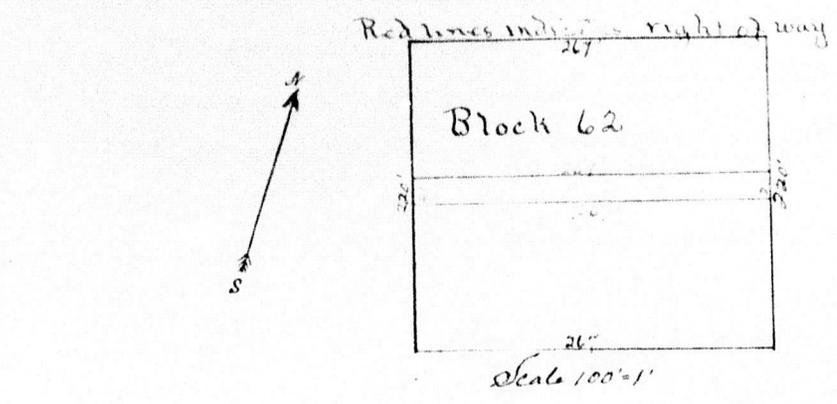
Beginning at a point on the western boundary of  
block 62 in the City of Albany Linn County, Oregon  
100 feet from the north west corner of said  
block and running thence easterly and parallel  
with the southern boundary of said block 133 1/2  
feet thence southerly and parallel with the  
western boundary of said block 20 feet thence  
westerly and parallel with the southern boundary  
of said block to the western boundary of said  
block thence northerly and along said western  
boundary to the point of beginning, also.

Beginning at a point on the eastern boundary  
of block 62 in the City of Albany Linn County,  
Oregon and 100 feet from the north east corner  
of said block and running thence westerly and  
parallel with the northern boundary of said  
block 133 1/2 feet thence southerly and parallel  
with the eastern boundary of said block  
10 feet thence easterly and parallel with the  
southern boundary of said block to the eastern  
boundary of said block thence northerly and  
along said eastern boundary to the point  
of beginning, also.

Beginning at a point on the eastern bound-  
ary of block 62 in the City of Albany Linn  
County, Oregon 100 feet from the south east  
corner of said block and running thence  
westerly and parallel with the southern bound-  
ary of said block 66 feet thence northerly  
and parallel with the eastern boundary  
of said block 10 feet thence easterly and  
parallel with the southern boundary

of said block to the eastern boundary of said block thence southerly and along said eastern boundary to the point of beginning; also, Beginning at a point within block 62 in the City of Albany, Linn County, Oregon which is 66 feet from the eastern and 100 feet from the southern boundaries of said block and running thence westerly and parallel with the southern boundary of said block 67 1/2 feet, thence northerly and parallel with the eastern boundary of said block 10 feet thence easterly and parallel with the southern boundary of said block 67 1/2 feet thence southerly to the point of beginning and that the following is a description of the required right of way for the construction of a sewer over and across said block.

Beginning at a point on the eastern boundary of block 62 in the City of Albany, Linn County, Oregon and 100 feet from the north east corner of said block and running thence westerly and parallel with the northern boundary of said block to the western boundary of said block thence southerly and along said western boundary 20 feet thence easterly and parallel with the southern boundary of said block to the eastern boundary of said block, thence northerly and along said eastern boundary to the point of beginning



That the above descriptions, plat and boundaries for  
such sewer are as surveyed and marked by me  
in pursuance of said resolution

W. E. Barr

City Surveyor

Section 5 That the report of said Surveyor of  
his said survey of a right of way for a  
sewer over and across block No 63 in  
the City of Albany Linn County Oregon which  
said original report is as follows be  
and the same is hereby in all things  
approved and adopted.

Albany Oregon May 7<sup>th</sup> 1892

To the Honorable Mayor and Council of the  
City of Albany

In accordance with Resolution  
No 23 said resolution having been adopted  
by the Council at a meeting thereof held on  
the 16<sup>th</sup> day of April 1892 I most respectfully  
report to you that I have made the following  
survey in block No 63 in the City of Albany  
Linn County Oregon as directed to be made  
by said resolution No 23 and hereby report  
that it is necessary to appropriate the  
following described parcels of land situated  
in said block for a right of way for  
the construction of a sewer over and  
across said block, to-wit:

Beginning at a point on the western bound-  
ary of block 63 in the City of Albany Linn  
County Oregon 110 feet from the north west  
corner of said block and running thence  
easterly and parallel with the southern  
boundary of said block 133 <sup>3</sup>/<sub>8</sub> feet thence  
southerly and parallel with the eastern  
boundary of said block 10 feet thence westerly

and parallel with the southern boundary of said block 66  $\frac{1}{16}$  feet thence northerly and parallel with the western boundary of said block 20 feet thence westerly and parallel with the northern boundary of said block to the western boundary of said block thence southerly and along said western boundary to the point of beginning, also.

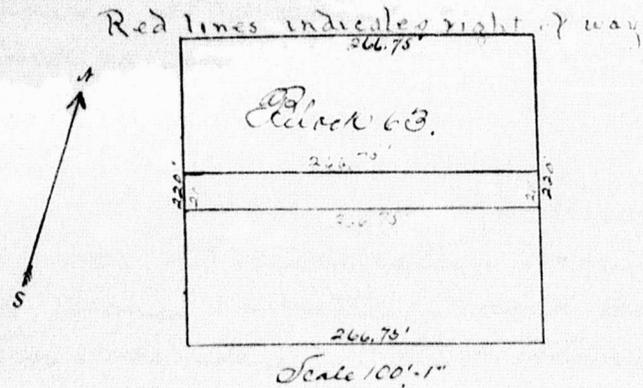
Beginning at a point within block 63 in the City of Albany Linn County Oregon which is 66  $\frac{1}{16}$  feet from the western and 100 feet from the northern boundaries of said block and running thence easterly and parallel with the northern boundary of said block 133  $\frac{3}{8}$  feet thence southerly and parallel with the eastern boundary of said block 20 feet thence westerly and parallel with the southern boundary of said block 66  $\frac{1}{16}$  feet thence northerly and parallel with the western boundary of said block 10 feet thence westerly and parallel with the northern boundary of said block 66  $\frac{1}{16}$  feet thence northerly to the point of beginning, also.

Beginning at a point on the eastern boundary of block 63 in the City of Albany Linn County Oregon 100 feet from the north east corner of said block and running thence westerly and parallel with the northern boundary of said block 66  $\frac{1}{16}$  feet thence southerly and parallel with the eastern boundary of said block 10 feet thence easterly and parallel with the southern boundary of said block to the eastern boundary of said block thence northerly and along said eastern boundary to the point of beginning, also.

Beginning at a point on the eastern boundary of block 63 in the City of Albany Linn County Oregon and 100 feet from the south east

corner of said block and running thence westerly and parallel with the southern boundary of said block 66 1/16 feet thence northerly and parallel with the eastern boundary of said block 10 feet thence easterly and parallel with the southern boundary of said block to the eastern boundary of said block thence southerly and along said eastern boundary to the point of beginning also

Beginning at a point on the western boundary of block 63 in the City of Albany Linn County Oregon 100 feet from the south west corner of said block and running thence easterly and parallel with the southern boundary of said block 66 1/16 feet thence northerly and parallel with the western boundary of said block 10 feet thence westerly and parallel with the southern boundary of said block to the western boundary of said block thence southerly and along said western boundary to the point of beginning and that the following is a description of the required right of way for the construction of a sewer sewer and across said block. Beginning at a point on the eastern boundary of block 63 in the City of Albany Linn County Oregon 100 feet from the north east corner of said block and running thence westerly and parallel with the northern boundary of said block to the western boundary of said block thence southerly and along said western boundary 20 feet thence easterly and parallel with the southern boundary of said block to the eastern boundary of said block thence northerly and along said eastern boundary to the point of beginning.



That the above descriptions of plat and boundaries for such sewer are as surveyed and marked by me in pursuance of said resolution

W B Barr  
City Surveyor

Section 6 That the said report of said City Surveyor of his said survey of a right of way for a sewer over and across Block No 64 in the City of Albany Linn County Oregon which said original report is as follows be and the same is hereby in all things approved and adopted

Albany Oregon May 3<sup>rd</sup> 1892

To the Honorable Mayor and Council of the City of Albany

In accordance with Resolution No 23 said resolution having been adopted by the Council at a meeting thereof held on the 16<sup>th</sup> day of April 1892 I most respectfully report to you that I have made the following survey in block No 64 in the City of Albany Linn County Oregon as directed to be made by said resolution No and hereby report that it is necessary to appropriate the following described parcels of land situated in said block for a right of way for the construction of a

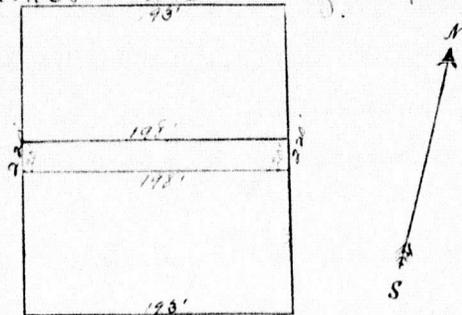
sewer over and across said block, to wit,  
 Beginning at a point on the western boundary  
 of block 64 in the City of Albany Linn County,  
 Oregon 100 feet from the north west corner  
 of said block and running thence easterly  
 and parallel with the northern boundary of  
 said block to the eastern boundary of said  
 block thence southerly and along said  
 eastern boundary 10 feet thence westerly  
 and parallel with the southern boundary  
 of said block 66 feet thence southerly and  
 parallel with the eastern boundary of said  
 block 10 feet thence westerly and parallel  
 with the southern boundary of said block  
 to the western boundary of said block  
 thence northerly and along said  
 western boundary to the point of beginning.

Beginning at a point on the eastern  
 boundary of said block 64 in the City  
 of Albany Linn County Oregon 100 feet  
 from the south east corner of said  
 block and running thence westerly and  
 parallel with the southern boundary of  
 said block 66 feet thence northerly and  
 parallel with the eastern boundary of  
 said block 10 feet thence easterly and  
 parallel with the southern boundary  
 of said block to the eastern boundary  
 of said block thence southerly and  
 along said eastern boundary to the  
 point of beginning and that the following  
 is a description of the required right  
 of way for the construction of a sewer  
 over and across said block.

Beginning at a point on the eastern  
 boundary of block 64 in the City of  
 Albany Linn County Oregon 100 feet from  
 the north east corner of said block  
 and running thence westerly and parallel

with the northern boundary of said block to the western boundary of said block thence southerly and along said western boundary 20 feet thence easterly and parallel with the southern boundary of said block to the eastern boundary of said block thence northerly and along said eastern boundary to the point of beginning.

Red lines indicates right of way



Scale 100' = 1"

That the above descriptions of lot and boundaries for such sewer are as surveyed and marked by me in pursuance of said resolution.

W. B. Barr  
City Surveyor

Section 7 This ordinance shall be in full force and effect from and after its approval by the Mayor

Passed the Council May 10<sup>th</sup> 1892.


Approved May 18<sup>th</sup> 1892.

Attest:

W. H. Hentons

Recorder of the City of Albany

J. S. Small Mayor



13

Records Certificate to Ordinance No. 246.

Office of City Recorder.

State of Oregon }  
County of Linn }

I, W. J. Henton, Recorder of the City of Albany, Oregon, do hereby certify that the foregoing Ordinance No. 246 is a true and correct transcript has by me, been carefully compared with the original ordinance bill No. 253, now on file in this office, and that it is a true and correct copy of all and the whole of said ordinance bill No. 253, as passed by the Council of said City May 10<sup>th</sup> 1892.

In testimony whereof I have hereunto set my hand and affixed the seal of the City of Albany, this 18<sup>th</sup> day of May A. D. 1892.

W. J. Henton  
Recorder of the City of Albany.

